

Kerry Milligan

David Preston

24 August 2013











Contents

1. Introduction	3
2. Methodology	4
3. Comparison with 2006 Survey	5
4. Recommendations	14
5. Quadrat Information Sheets	16
6. Quadrat Recording Sheets	29
7. References	56

1. Introduction

The purpose of this work was to re-survey the vegetation in a series of quadrats established in Ennerdale in 2006 (Miller 2006), and to compare current species and vegetation structure against the 2006 baseline in an attempt to measure ecological change in the valley. In total, ten 5m x 5m quadrats and sixteen 1m x 1m quadrats were surveyed between June and August 2013.

Site	Site Name	Quadrats	Grid Reference	Date surveyed
Reference				
01	Iron Crag	1m x 1m	NY 12182 12191	17/07/2013
		2 Quadrats		
02	Side Wood	5m x 5m	NY 11965 13912	24/06/2013
		2 Quadrats		
03	Silver Cove. (Cattle grazing	1m x 1m	NY 13030 13527	07/08/2013
	site-open)	2 Quadrats		
04	Silver Cove. (Cattle grazing	5m x 5m	NY 13249 13304	07/08/2013
	site wooded)	2 Quadrats		
05A	Silver Cove	1m x 1m	NY 13225 11232	15/07/2013
		2 Quadrats		
05B	Little Gowder Crag	1m x 1m	NY 14269 10888	15/07/2013
		2 Quadrats		
06	Dubs Quarry	1m x 1m	NY 18479 12781	07/08/2013
		2 Quadrats		
		5m x 5m		
		2 Quadrats		
07	Upper Valley South Side	1m x 1m	NY 18247 12635	13/08/2013
		5m x 5m		
08	River Liza Upper Bend	1m x 1m	NY 18900 12371	13/08/2013
		2 Quadrats		
		5m x 5m		
		2 Quadrats		
09	Northern Fell fence	1m x 1m	NY 16951 13854	13/08/2013
		5m x 5m		
10A	Ennerdale Water Shoreline	1m x 1m	NY 12388 13863	24/06/2013
	(Cattle)	2 Quadrats		
10B	Ennerdale Water Shoreline(1m x 1m	NY 12436 13870	24/06/2013
	No Cattle)	2 Quadrats		.,

2. Methodology

Survey work was carried out over four days (24 June, 15 July, 7 Aug and 13 Aug). Quadrats were relocated using a hand held GPS (Garmin eTrex Venture HC) and with reference to the sketch maps in the 2006 report. In all cases the exact location of the quadrat was re-found thanks to wooden pegs/metal markers installed in 2006. Wooden pegs, stobs and fence posts were re-marked using orange marker paint, and replaced where necessary. A 30m tape measure and/or string was used in conjunction with four corner posts to mark the 5m x 5m quadrats, and a 1m x 1m rigid quadrat frame or string to mark the 1m x 1m quadrats.

All vascular plants and bryophytes in the quadrats were recorded together with bare ground, rock and tree stumps/brash. Where necessary, small bryophyte samples were collected for later identification. In total of 60 species of vascular plants and 38 species of bryophytes were recorded from the quadrats. As in 2006, time was not spent separating *Festuca rubra/F. ovina, or Polytrichum commune/ Polytrichastrum formosum*, or *Sphagnum palustre/papillosum*.

Cover of each species plus bare ground/rock/wood was estimated and assigned a DOMIN score. Height measurements were made for significant species (species with high cover, indicators such as heather/bilberry, and those recorded in 2006) by taking up to 10 measurements for each species to produce an average. For grasses and sedges, two measurements were taken; one of the inflorescence and one of the leaf.

Photographs were taken of each quadrat from approximately the same locations as in 2006. A paper copy of the 2006 report photographs was used on site to try to replicate each frame as closely as possible. Photograph numbers were recorded on the field recording form, then later re-numbered using the quadrat number and size

The exact position of the quadrat was noted using the GPS, and checked against the grid reference recorded in 2006. In all cases the 2006 grid reference proved fairly accurate, but a new reading was recorded and used on the recording sheets. Altitude was checked on Memory Map (as the GPS did not prove reliable) and minor changes were made where required.

The 2006 sketch maps proved sufficient to easily re-locate the quadrats in most cases, but where necessary, the maps have been annotated (in red) with additional information to clarify.

Botanical nomenclature follows Stace (1997) for vascular plants. For bryophytes, the relatively recent British Bryological Society field guide (Atherton, Bosanquet and Lawley Eds 2010) was used rather than Smith (2004) and Paton (1999)

3. Comparison with 2006 Survey

The full data is presented in Section 6 as a series of quadrat recording sheets

01 IN 1 x 1m Iron Crag

Vascular plants- There was little change from 2006 with no additional species. *Agrostis capillaris* was not re-found. Cover of *Agrostis canina* had reduced from 6 to 4 whilst cover of *Carex pilulifera* increased from 5 to 7. The main change was in vegetation height. The average height of *Calluna vulgaris* was reduced from 20cm in 2006 to 11.5cm in 2013 whilst *Vaccinium vitis-idaea* was reduced from 15cm to 4cm.

Bryophytes-*Dicranum scoparium* was not re-found, however *Polytrichum commune* was a new record. Cover of *Hypnum jutlandicum* was reduced from 7 to 4. **Lichens**- Cover of *Cladonia* was reduced from 3 to 1

Reasons for change

The reduced height of ericoids and reduction in cover of *Hypnum jutlandicum* are likely to be due to sheep grazing as the exclosure in which the quadrat is located is no longer stockproof. There is now little difference between the vegetation inside and outside the enclosure.

01 OUT 1 x 1m Iron Crag

Vascular plants-All of the species recorded in 2006 were re-found and there were no additional species, however there were some changes in cover; *Empetrum nigrum* reduced from 3 in 2006 to 1 in 2013, *Festuca ovina/rubra* reduced from 6 to 4, *Galium saxatile* increased from 3 to 5. Vegetation height has remained more or less constant although *Calluna vulgaris* was reduced from 7cm in 2006 to 3.5cm in 2013.

Bryophytes-All species found in 2006 were still present, however cover of *Hypnum jutlandicum* has reduced from 7 to 3. *Racomitrium languinosum* was a new record.

Reasons for change

This quadrat is largely unchanged from 2006.

02 IN 5 x 5m Side Wood

Vascular plants-All species were re-found with one addition, *Hyacinthoides non-scriptus*. There were no significant changes in cover. The *Sorbus aucuparia* and *Quercus petraea* seedlings/saplings have grown but not increased in cover. Height of other vegetation was found to be largely the same. **Bryophytes**-*Isothecium myosuroides, Rhytidiadelphus triquetrus, Pseudoscleropodium purum* and *Diplophyllum albicans* were not re-found, however *Dicranum scoparium* and *Pleurozium schreberi* were new records. Cover of *Hylocomium splendens* was reduced from 5 to 2, *Hypnum jutlandicum* from 3 to 1, *Plagiothecium undulatum* from 3 to 1, and *Scapania gracilis* from 3 to 1.

Reasons for change

Hyacinthoides non-scriptus was probably present in 2006 but not found due to the later survey date. Whilst the saplings had grown, they are probably being suppressed by shade. N.B. The exclosure in which the quadrat is located is no longer stockproof. Wool was noted and one of the Sorbus saplings had been frayed by deer.

02 OUT 5 x 5m Side Wood

Vascular plants-All species recorded in 2006 were re-found in 2013. New records for this quadrat were *Conopodium majus, Crataegus monogyna, Cirsium sp, Potentilla erecta, Luzula multiflora, Oreopteris limbosperma* and *Fraxinus excelsior*. Cover of *Pteridium aquilinum* was reduced from 4 in 2006 to 2 in 2013, whilst *Vaccinium myrtillus* cover increased from 3 to 5, but otherwise cover was largely the same.

Bryophytes- *Dicranella heteromalla* and *Mnium hornum* were not refound. *Cephalozia bicuspidata* and *Rhizomnium punctata* were new records.

Reasons for change

The decrease in cover of *Pteridium aquilinum* may be due to increased shading from the tree canopy.

03 IN 1 x 1m Silver Cove Cattle Grazing site (open)

Vascular plants-Agrostis canina, Carex viridula ssp oedocarpa, Festuca ovina/rubra and Oxalis acetosella were not recorded in 2013. The Picea sitchensis seedling recorded in 2006 is now a 3 metre sapling which dominates the quadrat (cover 1 in 2006, 10 in 2013). Cover of Calluna vulgaris has also increased significantly from 3 to 9, with height also increasing from 37cm to 70cm. The 6 Sorbus aucuparia seedlings of 2006 (cover 2, height 27cm-66cm) have become 5 saplings (cover 5, height 2 metres). Cover of Deschampsia flexuosa has reduced from 9 to 2.

Bryophytes- *Sphagnum tenellum, Polytrichum commune* and *Diplophyllum albicans* were not recorded in 2013, however *Sphagnum quinquefarium, S. russowii* and *Lophocolea bidentata* were new records. Cover of *Rhytidiadelphus loreus* was reduced from 5 to 2.

Reasons for change

The exclosure in which the quadrat is located is developing into a spruce/rowan thicket as a result of no grazing. See Photo 17.

03 OUT 1 x 1m Silver Cove Cattle Grazing site (open)

Vascular plants-*Festuca ovina/rubra, Betula sp* and *Sorbus aucuparia* were not found in 2013. *Carex binervis, Dryopteris dilatata, Picea sitchensis* and *Vaccinium myrtillus* were all new records. *Calluna vulgaris* had the same cover in both surveys but the plant was dead in 2013. Cover of *Agrostis canina* increased from 4 in 2006 to 7 in 2013, whilst cover of *Deschampsia flexuosa* was reduced from 8 to 6.

Bryophytes-*Lophozia ventricosa* was not re-found in 2013, however *Dicranum majus, Pleurozium schreberi, Thuidium tamarisciunum, Barbilophozia floerkei* and *Diplophyllum albicans* were new records . Cover *of Polytrichum commune/P.formosum* was reduced from 3 in 2006 to 1 in 2013. **Rock/Bare ground**-Cover reduced from 4 in 2006 to 1 in 2013.

Reasons for change

Sorbus aucuparia and *Betula* seedlings appear to have been browsed off. The increase in bryophyte species probably just reflects natural colonisation of a relatively recent clearfell, possibly with increasing humidity as the adjacent exclosure develops into woodland.

04 IN 5 x 5m Silver Cove cattle grazed site (wooded)

Vascular plants-Festuca ovina/rubra and Oxalis acetosella were not re-found, however Dryopteris dilatata and Picea sitchensis were new records. Cover was found to be largely the same as in 2006, however Vaccinium myrtillus had increased from 4 to 6 whilst Anthoxanthum odoratum had reduced from 4 to 2. The Sorbus aucuparia saplings had increased significantly in height (from 10-80cm in 2006 to 35-300cm in 2013) and Vaccinium myrtillus had also increased in height from 21cm to 30cm. Bryophytes- Pseudotaxiphyllum elegans and Scapania nemorea were not re-found however Dicranum majus, Dicranum scoparium, Polytrichum commune/P. formosum, Rhytidiadelphus loreus, Sphagnum palustre/papillosum, Barbilophozia floerkei and Scapania gracilis were new records. There were significant decreases in cover for a number of mosses; Hypnum jutlandicum (from 4 to 2), Plagiothecium undulatum (from 5 to 3), Pleurozium schreberi (from 7 to 2), Pseudoscleropodium purum (from 4 to 2) Rhytidiadelphus squarrosus (from 8 to 3) and Thuidium tamariscinum (from 3 to 1)

Reasons for change

There has been a definite response to the exclusion of grazing. The vegetation has become thick and spongy with bryophytes now obscuring fallen trees and stumps (compare Photos 19,20 and 21), and *Vaccinium* and *Sorbus* have grown significantly.

04 OUT 5m x 5m Silver Cove Cattle Grazing site (wooded)

Vascular plants-No loss of species, however six new species were recorded in 2013;*Betula sp, Blechnum spicant, Carex pilulifera, Dryopteris dilatata, Oxalis acetosella* and *Picea sitchensis*. For species recorded in both surveys, cover remained largely the same, the only change being *Festuca ovina/rubra* which reduced from 4 to 2. Vegetation measurements show that *Calluna vulgaris* reduced from an average of 26cm in 2006 to 14cm in 2013, and *Vaccinium myrtillus* from 25cm to 14cm. Whilst the number of *Sorbus aucuparia* seedlings/saplings increased from 3 to 8, the height range reduced from 20-52cm in 2006 to 7-40cm in 2013.

Bryophytes-Sphagnum tenellum, Barbilophozia floerkei and Lophocolea bidentata were not recorded in 2013. Sphagum palustre/ papillosum, S. quinquefarium, Campylopus flexuosus, Pseudotaxiphyllum elegans and Scapania gracilis were new records. There was a significant decrease in cover of Pleurozium schreberi (from 5 to 1), Pseudoscleropodium purum (from 5 to 2), Rhytidiadelphus squarrosus (from 8 to 3) and Scapania nemorea (from 3 to 1).

Reasons for change

The reduced height of Calluna, Vaccinium and Sorbus suggests deer browsing and cattle grazing .

05A IN 1x1 Silver Cove

Vascular plants-*Huperzia selago* was not re-found. No new species were recorded. Cover of *Nardus stricta* has reduced from 7 to 3, *Carex pilulifera* from 6 to 2 and *Vaccinium myrtillus* from 3 to 1. Cover of *Narthecium ossifragum* has increased from 3 to 5. Elsewhere in the exclosure *Calluna vulgaris* was developing well, *Empetrum nigrum* was present and *Narthecium ossifragum* was flowering.

Bryophytes- *Hylocomium splendens*, *Hypnum jutlandicum* and *Rhytidiadelphus squarrosus* were not re-found, however *Sphagnum* was a new record.

Reasons for change

In the absence of grazing a dense thatch has developed. This has probably resulted in the loss of *Huperzia selago* and the reduction of cover of *Nardus stricta* and *Carex pilulifera*.

05A OUT 1x1 Silver Cove

Vascular Plants- Agrostis capillaris was not re-found. Otherwise there was no significant change in species and cover between 2006 and 2013. There was a significant reduction in height for *Calluna vulgaris* from 13cm to 7cm and a lesser reduction for *Vaccinium myrtillus* from 8cm to 5cm. **Bryophytes-***Polytrichum commune*, and *Pleurozium schreberi* were new records. Two species showed a reduction in cover; *Hypnum jutlandicum* (from 3 to 1) and *Diplophyllum albicans* (from 3 to 1).

Reasons for change

The reduction of height of ericoids suggests that grazing pressure may be heavier than in 2006. This may be because sheep are drawn to the adjacent exclosure.

05B IN 1x1 Little Gowder Crag

Vascular Plants-Huperzia selago and Agrostis canina were not re-found in the quadrat however were present elsewhere within the exclosure . Deschampsia flexuosa, which was not recorded in 2006, had a cover of 5 in 2013, however, there had been a reduction of cover for Festuca ovina/rubra from 9 in 2006 to 4 in 2013. Cover of Galium saxatile was reduced from 4 to 1.
Vegetation height has increased; Festuca ovina/rubra increasing from 4cm/
17cm(leaves/inflorescence) to 17cm/27cm and Vaccinium myrtillus increasing from 3cm to 11cm.
Bryophytes-Diplophyllum albicans was not re-found. Cover of Polytrichum commune increased from

Reasons for change

In the absence of grazing the vegetation has become luxuriant and spongy. This may be the cause for the loss of *Huperzia selago*. Heavy grazing may have led to *Deschampsia flexuosa* being overlooked in 2006.

05B OUT 1x1 Little Gowder Crag

Vascular plants-There was no change in species between 2006 and 2013. Cover of *Festuca ovina/ rubra* decreased from 9 to 5 whilst the cover of following species increased; *Agrostis canina* (from 3 to 5), *Diphasiastrum alpinum* (from 3 to 4), *Potentilla erecta* (from 2 to 4) and *Vaccinium myrtillus* (from 3 to 5). There was little change in vegetation height. *Diphasiastrum* was being uprooted by grazing sheep.

Bryophytes-Rhytidiadelphus loreus was not re-found.

5 in 2006 to 8 in 2013 and *Hypnum jutlandicum* reduced from 3 to 1.

Reasons for change

Although the results suggest little change, the presence of the exclosure fence appears to be attracting and concentrating sheep to the area resulting in increased grazing and trampling in this quadrat. See photos 43 to 46.

06 IN 1x1 Dubs Quarry

Vascular plants-*Carex pilulifera , Digitalis purpurea* and *Juncus squarrosus* were not re-found. *Deschampsia cespitosa* and *D. flexuosa* were new records. Cover of *Agrostis capillaris* reduced from 8 to 4 whilst *Festuca ovina/ rubra* increased from 2 to 4 and *Vaccinium myrtillus* from 1 to 4. *Calluna vulgaris* increased in height from 20cm to 35cm.

Bryophytes-*Campylopus flexuosus* and *Dicranella heteromalla* were not re-found but *Kindbergia* (*Eurhynchium*) *praelongum* was a new record. *Polytrichum commune*/*P. formosum* increased in cover from 2 to 4.

Rocks and bare ground-There were no rocks or bare ground visible in 2013 (cover in 2006; rocks-4, bare ground-1).

Reasons for change

In 2006 this was a recent clearfell. The quadrat has now become completely vegetated. Early colonisers such as *Digitalis purpurea* and *Juncus squarrosus* have been lost as the vegetation has developed.

06 IN 5x5 Dubs Quarry

Vascular plants-*Carex pilulifera, C. viridula ssp. oedocarpa, Cerastium fontanum, Digitalis purpurea, Senecio jacobea* and *Epilobium brunnescens* were not re-found. *Betula* sp and *Sorbus aucuparia* were new records. Cover of most species was similar between 2006 and 2013, however, *Deschampsia cespitosa* increased from 2 to 7 and *D. flexuosa* from 4 to 7. *Calluna vulgaris* increased in height from 24cm in 2006 to 38cm in 2013.

Bryophytes-*Dicranella heteromalla, Dicranum scoparium* and *Pogonatum urnigerum* were not refound. But *Kinbergia (Eurhynchium) praelongum , Pleurozium schreberi* and *Rhytidiadelphus squarrosus* were new records.

Tree stumps, bare ground and rock-whilst the cover of tree stumps and brash has remained the same the cover of rock reduced from 3 to 1 and bare ground was no longer present.

Reasons for change

In 2006 this was a recent clearfell. *Cerastium fontanum Senecio jacobea ,Digitalis purpurea* and *Epilobium brunnescens* are early colonisers of open ground which have been lost as the vegetation cover has increased, and seedlings of *Betula* and *Sorbus* have appeared.

06 OUT 1x1 Dubs Quarry

Vascular plants-*Betula sp , Calluna vulgaris* and *Vaccinium myrtillus* were not present in 2013 but *Holcus lanatus* was a new record. Cover of *Festuca ovina/ rubra* was reduced from 6 to 2, *Juncus squarrosus* from 4 to 2, but *Galium saxatile* increased from 4 to 6. Vegetation heights were broadly similar to 2006.

Bryophytes- *Rhytidiadelphus squarrosus* was a new record. Cover of *Polytrichum commune/P. formosum* reduced from 6 to 3.

Reasons for change See 06 OUT 5x5.

06 OUT 5x5 Dubs Quarry.

Vascular plants-*Carex viridula ssp oedocarpa , Chamerion angustifolium* and *Digitalis purpurea* were not re-found. *Anthoxanthum odoratum , Dryopteris borreri , Holcus lanatus* and *Sorbus aucuparia* were new records. Cover of *Galium saxatile* increased from 4 to 7 , *Carex binervis* from 3 to 5 and *Deschampsia flexuosa* from 6 to 8 and *Picea sitchensis* from 1 to 3. Cover of *Festuca ovina/rubra* reduced from 5 to 3.The *Picea sitchensis* seedling (36cm in 2006) has become a 200cm sapling, whilst *Calluna vulgaris* has increased in height from 20cm to 35cm.

Bryophytes-*Hylocomium splendens* and *Pseudotaxiphyllum elegans* were not re-found. *Campylopus flexuosus* and *C. introflexus* were new records.

Tree stumps, bare ground and rock-Whilst the cover of tree stumps and brash has remained the same the cover of rock has reduced from 3 to 1.

Reasons for change

The vegetation is responding to clearfelling. Early colonisers such as *Chamerion angustifolium* and *Digitalis purpurea* have been lost . *Sorbus aucuaparia* has become established (2 seedlings) together with a *Picea sitchensis* sapling. Although open to grazing, this does not appear to be affecting the vegetation with *Calluna* increasing in height and tree seedlings/saplings becoming established .

07 No exclosure 1x1 Upper Valley South side

Vascular plants-*Carex binervis, C.pilulifera* and *Digitalis purpurea* were not present in 2013, however *Deschampsia cespitosa, D. flexuosa ,Galium saxatile ,Holcus lanatus* and *Vaccinium myrtillus* were new records. Cover of *Agrostis canina* increased from 2 to 4 and *Calluna vulgaris* from 1 to 5 whilst *Festuca ovina/ rubra* reduced from 4 to 2. Height of *Calluna* increased from 7cm in 2006 to 25cm in 2013.

Bryophytes-*Campylopus flexuosus, Hypnum jutlandicum* and *Plagiothecium undulatum* were not refound, but *Rhytidiadelphus squarrosus* was a new record. Cover of *Polytrichum commune / P.formosum* reduced from 5 to 3.

Rocks and bare ground-No bare ground or rocks were present in 2013.

Reasons for change

See 07 No exclosure 5x5 Upper Valley South side

07 No exclosure 5x5 Upper Valley South side

Vascular plants-*Digitalis purpurea* and *Festuca vivipara* were not re-found. *Erica cinerea, Holcus lanatus* and *Potentilla erecta* were new records. There has been significant change in cover for several species; *Deschampsia flexuosa* increased from 4 to 7, *Luzula multiflora* from 1 to 3, *Picea sitchensis* from 1 to 3 and *Calluna vulgaris* from 3 to 5 whilst *Carex piluifera* reduced from 7 to 1.The one *Picea sitchensis* seedling in 2006 (20cm) has become 4 saplings (20-200cm), Whilst the 12 planted Quercus sp(height 2006 25-48cm) have reduced to four saplings (height 2013 10-30cm). **Bryophytes**-*Campylopus introflexus* and *Dicranella heteromalla* were not re-found whilst *Rhtidiadelphus squarrosus, Nowellia curvifolia, Lepidozia reptans* and *Diplophyllum albicans* were new records.

Rocks,Bare Ground and Tree Stumps-Cover of rock/ bare ground has reduced from 4 to 1.Cover of trees stumps and brash has reduced from 3 to 1

Reasons for change

In 2006 this was a recent clearfell which had just been restocked with broadleaves. The increase in cover and new species recorded in 2013 reflect natural colonisation and spread of vegetation.

08 IN 1x1 River Liza upper bend

Vascular plants-*Calluna vulgaris, Juncus squarrosus, Picea sitchensis* and *Pinus sylvestris* have been lost. *Luzula multiflora, Nardus stricta* and *Vaccinium myrtillus* are new records. *Molinia caerulea* has significantly increased in cover from 2 to 5 whilst *Deschampsia flexuosa* has decreased from 9 to 4. **Bryophytes-***Hypnum jutlandicum* and *Sphagnum papillosum/ palustre* are new records. Cover of *Polytrichum commune/ P. formosum* reduced from 7 to 4.

Reasons for change See 08 IN 5x5

08 IN 5x5 River Liza upper bend

Vascular plants-Juncus conglomeratus and Potentilla erecta were not re-found. Agrostis canina, Betula sp, Chamerion angustifolium, Galium saxatile and Nardus stricta were new records. Cover of Picea sitchensis increased from 2 to 4 with three saplings now 200cm tall. The Pinus sylvestris has grown from 39cm in 2006 to 100-200cm in 2013. Calluna vulgaris has increased in height from 32 to 45cm.

Bryophytes-Brachythecium rutabulum, Dicranella heteromalla and Nardia scalaris were not refound, however seven new species were recorded; Atrichium undulatum, Hylocomium splendens, Pseudotaxiphyllum elegans, Rhytidiadelphus squarrosus, Sphagnum papillosum/ palustre, Diplophyllum albicans and Lophocolea bidentata.

Bare rock and tree stumps-The cover of tree stumps and brash has reduced from 3 to 1 and rock from 2 to 1.

Reasons for change

With the exclusion of deer and livestock this is becoming a thicket stage area of conifer. The increase in bryophyte species is probably due to the moist microclimate which is developing as the trees become established.

08 OUT 1x1 River Liza upper bend

Vascular plants-*Festuca ovina/ rubra* and Juncus squarrosus have been lost but Agrostis capillaris, fern sp, Galium saxatile, Luzula mulitflora and Potentilla erecta are new records. There has been a significant reduction in cover of Calluna vulgaris from 8 to 3 concomitant with a decrease in height from 45cm in 2006 to 7cm in 2013 (See photo70 & 71). Cover of Carex echinata has increased from 2 to 4 and C. panicea from 3 to 4.

Bryophytes-*Barbilophozia floerkei* and *Diplophyllum albicans* were not re-found whilst *Hypnum jutlandicum* and *Campylopus flexuosus* were new records. Cover of *Polytrichum/P. formosum* reduced from 5 to 3.

Reasons for change See 08 OUT 5x5

08 OUT 5x5 River Liza upper bend

Vascular plants-Athyrium felix-femina, Blechnum spicant, Chamerion angustifolium, Deschampsia cespitosa and Rumex acetosella were not re-found. Dryopteris borreri, Galium saxatile, Luzula multiflora and Nardus stricta were new records. Cover of four species had reduced significantly; Calluna vulgaris from 5 to 3 Carex echinata from 3 to 1, Deschampsia flexuosa from 8 to 5, Dryopteris dilitata from 3 to 1. The three seedlings of Picea sitchensis with a cover of 1 in 2006 (height 22-53cm) have become two saplings with a cover of 2 with a height of 30-150cm. **Bryophytes**- Dicranella heteromalla, Kindbergia (Eurhynchium) praelongum and Plagiothecium undulatum were not re-found. Dicranum scoparium, Rhytidiadelphus loreus, Sphagnum inundatum and Lophocolea bidentata were new records.

Reasons for change

This quadrat is located on a route used by cattle where they are funnelled between the river and the deer fence/ stock fence. There is therefore a high level of disturbance which has contributed to the reduction of cover of several species.

09 No exclosure 1x1 Northern Fell Fence

Vascular plants-Seven new species were recorded in 2013; *Agrostis capillaris, Anthoxanthum odoratum, Carex binervis, Digitalis purpurea, Galium saxatile, Holcus lanatus* and *Vaccinium myrtillus.* Cover of *Calluna vulgaris* decreased from 3 to 1 and *Deschampsia flexuosa* from 7 to 5 whilst *Festuca ovina/ rubra* increased from 3 to 5.

Bryophytes-*Polytrichum juniperinum* was not re-found. Five new species were recorded; *Pogonatum urnigerum*, *Polytrichum commune/ P. formosum*, *Rhytidiadelphus squarrosus*, and *Hylocomium splendens*.

Bare ground and rock-The cover of bare ground had reduced from 8 to 4 and rock from 4 to 1.

Reasons for change See 09 No exclosure 5x5

09 No exclosure 5x5 Northern Fell Fence

Vascular plants-The number of vascular plant species recorded increased from 7 in 2006 to 17 in 2013. *Agrostis capillaris, Anthoxanthum odoratum, Carex binervis, Cerastium fontanum, Digitalis purpurea, Holcus lanatus, Juncus effusus, Juncus squarrosus, Luzula multiflora, Nardus stricta* and *Rumex acetosella* were all new records. *Senecio vulgaris* was not re-found. Cover of *Calluna vulgaris* decreased from 3 to 1 and *Deschampsia flexuosa* from 7 to 5 whilst *Festuca ovina / rubra* increased from 3 to 5. There has been little change in vegetation heights.

Bryophytes- Five new species were recorded in 2013; *Hylocomium splendens, Pogonatum urnigerum, Polytrichum commune/ P. formosum, Rhytidiadelphus loreus* and *Rhytidiadelphus squarrosus* whilst *Hypnum jutlandicum* and *Polytrichum juniperinum* were not re-found. *Cladonia sp* was also new in 2013.

Rocks, bare ground and tree stumps and brash-The cover of bare ground reduced from 8 to 1

Reasons for change

In 2006 this was a recently felled spruce plantation with significant bare ground and very few species present. The changes reflect natural colonisation. Sheep are using a quadrat marker post for rubbing and this is causing localised trampling and grazing within the 1x1 quadrat.

10A Cattle 1x1 Ennerdale Water shore (cattle)

Vascular plants- *Pedicularis sylvatica* and *Calluna vulgaris* were new records. Cover of *Trichophorum cespitosum* reduced from 4 in 2006 to 1 in 2013 whilst *Drosera rotundifolia* increased from 1 to 3. Heights have remained unchanged.

Bryophytes-*Sphagnum papillosum / palustre* is a new species for 2013 whilst *Racomitrium aciculare* was not re-found.

Rock and bare ground- Cover of bare ground and rock has remained the same.

Reasons for change

There has been little change within this quadrat, however since 2006 there appears to have been some erosion of the shoreline below the quadrat which may have made the vegetation within the quadrat more exposed to wave action. (See photos 85 to 87).

10B No Cattle 1x1 Ennerdale Water shore (no cattle)

Vascular Plants- *Littorela uniflora* and *Carex echinata* are new records for this quadrat. Cover of *Molinia caerulea* has decreased from 7 to 4, *Nardus stricta* from 7 to 5, *Carex viridula ssp oedocarpa* from 4 to 1 whilst *Drosera rotundifolia* has increased from 1 to 3. The height of *Molinia* decreased from 16cm (leaves)/ 30 cm (inflorescence) to 7cm for leaves (no inflorescences present at time of survey).

Bryophytes- Hylocomium armoricum, Rhytidiadelphus squarrosus, Nardia scalaris and Scapania undulata were not re-found. Cover of Campylopus atrovirens had reduced from 2 to 1 and Polytrichum commune from 3 to 1,

Reason for change

There appears to have been some erosion of the shoreline below the quadrat which may have made the vegetation within the quadrat more exposed to wave action. The vegetation could also be affected by grazing by geese (feathers and droppings present in 2013).The height of the *Molinia* probably reflects the earlier date of survey in 2013. NB Cattle are now present in this area (see Recommendations).

4. Recommendations

Repair of Exclosures

The exclosures at 01 (Iron Crag) and 02 (Side Wood) are no longer stockproof. At 01 the entire 25m x 25m exclosure needs replacing (i.e. 100m of stock netting and barbed wire plus c 28 posts). At 02 a birch tree has fallen on one side of the exclosure. All other exclosures are functioning but should be checked periodically.

Avoidance of edge effects

In 2006 quadrats were set up 1.0m, 1.5m or 2.0m from the exclosures to avoid edge effects. Quadrats 01-OUT-1x1, 03-OUT-1x1, 05B-OUT-1x1, 08-OUT-1x1, and 08-OUT-5x5 were all found to have been affected by the livestock congregating around the exclosures or by being funnelled by the exclosure fence (08-OUT-1x1, and 08-OUT-5x5). In 09 the stob marking the corner of both the 1x1m and 5x5m quadrats is being used as a rubbing post by sheep. It may be worth moving quadrats 01-OUT-1x1 and , 05B-OUT-1x1 further away from the exclosure fences. Because of the proximity of the river, it would not be possible to move 08-OUT-1x1 and 08-OUT-5x5 further away from the fence. It is suggested that this quadrat be re-located to another side of the deer fenced exclosure to avoid trampling caused by the pinch point between the fence and the river.

In the next five to ten years, a fast growing spruce tree in Quadrat 03-IN-1x1 will begin to affect the vegetation in the adjacent quadrat (03-OUT-1x1). It is suggested that a new 03-OUT-1x1 plot be established at least 5 to 10m away from the exclosure fence to avoid this edge effect.

Recording vegetation heights

The specification required height measurements for 'significant' species. This was interpreted as species with the greatest cover within each quadrat. In some cases these were different from the species considered significant in 2006, so where possible measurements were obtained for the same species as in 2006 as well as those with the greatest cover to allow comparisons between surveys. It may be more useful in future if height data is collected for key indicators such as heather, bilberry, tree seedlings, together with average sward height and inflorescence height for all grasses.

Vegetation Cover

In addition to recording cover for individual species it may be useful to record vegetation cover at a more general level e.g. cover of bryophytes, grasses, trees. This may give a better picture of broad changes in the vegetation.

Quadrat size

Although they take longer to survey, 5m x 5m quadrats give a more representative picture of the vegetation in an area than 1m x 1m quadrats. They have a greater diversity of species and are less prone to localised effects. Several of the 5x5m quadrats have 1x1m quadrats nested within them (06, 07,08 and 09). It was felt that these 1x1m quadrats could be dropped in future surveys, with time and effort better re-directed to establishing and surveying additional quadrats.

Accessibility

03-IN-1x1 . In 2013 this quadrat was dominated by a single fast growing spruce sapling. It may not be physically possible to re-survey this quadrat next time!

09-No exclosure-1x1 and 5x5. These quadrats are located high up on the northern fell side near the fence. There is no path nearby. As trees become established in this area, locating the plot and accessing it will become more difficult. A route to the site may have to be cleared and marked. Given the difficult access, it may be sensible to relocate this quadrat, or to establish another one nearby to

make the climb more worthwhile. Consideration should be given to establishing another 5m x 5m quadrat above the fell fence in an area which has never been under forestry as a control.

Cattle grazing

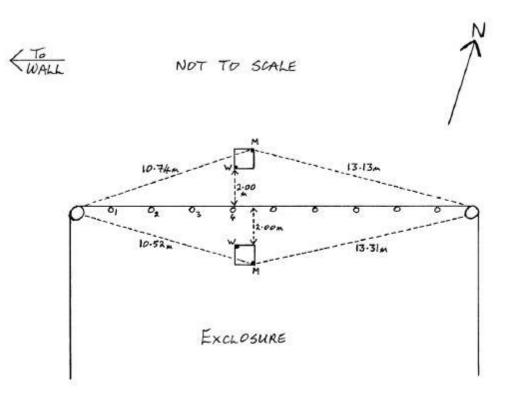
In 2006 quadrats 10A-Cattle-1x1 and 10B-NoCattle-1x1 on the Ennerdale lake shore were set up to compare cattle grazed and non-cattle grazed vegetation. In 2013 cattle were grazing in both compartments. Another quadrat could be established on the lake shore within Side Wood which is not grazed by cattle so that a meaningful comparison can be made

Timing of survey

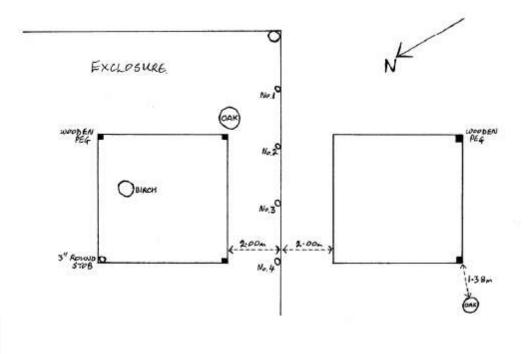
In 2006, the survey work was carried between mid August and early September. In 2013, the contract was let in May with a deadline of mid August, so some of the survey work was carried out in June and July. It is recommended that future re-surveys should be carried out in August to give consistency and allow meaningful comparison of data.

5. Quadrat Information Sheets

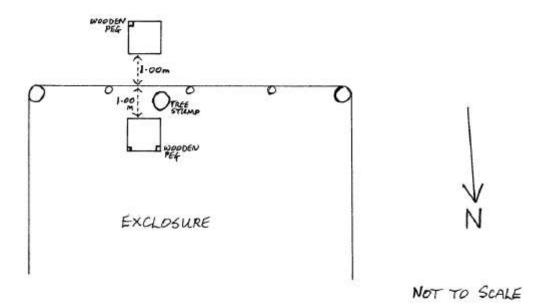
Site Reference number	01			
Site Name	Iron Crag			
Location	On top of fell above Iron Crag			
Quadrat reference	2 Quadrats 01-IN-1x1 8	& 01-OUT-1x1		
Grid Reference	NY 12182 12191			
Altitude	632m	632m		
Size of Quadrat	1m x 1m	1m x 1m		
Alignment of Quadrat	Parallel & 90° to NW side of exclose	Parallel & 90° to NW side of exclosure fence		
Location of pegs	01-IN-1x1	01-OUT-1x1		
	E corner – metal ground marker	N corner -metal ground marker		
	W corner- wooden peg	S corner- wooden peg		
	S&N corner- no peg/marker	E&W corner – no peg/marker		
Distance from exclosure	2m from exclosure fence			



Site Reference number	02			
Site Name	Side Wood			
Location	Broadleaved woodland south side	e of Ennerdale Water		
Quadrat reference	2 Quadrats. 02-IN-5x5 & 0	2-OUT-5x5		
Grid Reference	NY 11965 13912			
Altitude	140m	140m		
Size of Quadrat	5m x 5m	5m x 5m		
Alignment of Quadrat	Parallel and 90 ⁰ to exclosure fend	Parallel and 90 ⁰ to exclosure fence		
Location of pegs	02-IN-5x5	02-OUT-5x5		
	N corner- 3" wooden stob	S corner- wooden peg		
	E corner –wooden peg	W corner –wooden peg		
	W&S corners –wooden pegs	N&E corners- no pegs		
Distance from exclosure	2m from exclosure fence			



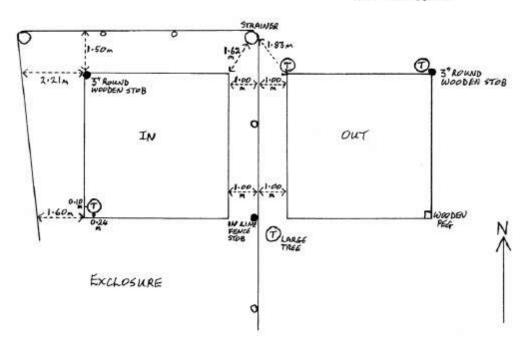
Site Reference number	03			
Site Name	Silver Cove cattle grazing site (op	Silver Cove cattle grazing site (open)		
Location	Open clear fell area west side of	Woundell Beck		
Quadrat reference	2 Quadrats. 03-IN-1x1 &	03-OUT-1x1		
Grid Reference	NY13030 13527			
Altitude	145m			
Size of Quadrat	1m x 1m	1m x 1m		
Alignment of Quadrat	Parallel and 90 ⁰ to top exclosure	Parallel and 90 ⁰ to top exclosure fence		
Location of pegs	03-IN-1x1	03-OUT-1x1		
	NE corner-wooden peg(painted	SE corner- wooden peg		
	orange)	orange)		
	NW corner-wooden peg			
Distance from exclosure	1m from exclosure top fence. Fe	1m from exclosure top fence. Fence painted orange on line		
	between IN and OUT quadrats	between IN and OUT quadrats		



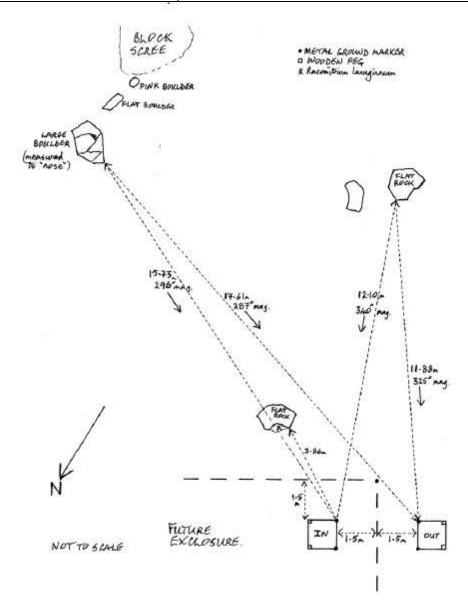
Site Reference number	04		
Site Name	Silver Cove cattle grazed site (wooded)		
Location	In larch wood just SE of confluence	of Deep Gill with Silvercove Beck	
Quadrat reference	2 Quadrats 04-IN-5x5 & 04	-OUT-5x5	
Grid Reference	NY 13249 13304		
Altitude	197m		
Size of Quadrat	5m x 5m		
Alignment of Quadrat	Parallel and 90° to E side of exclosure fence		
Location of pegs	04-IN-5x5	04-OUT-5x5	
	-NW corner- 3" rounded wooden	-NE corner- 3" wooden	
	stob (painted orange)	stob(painted orange	
		SE corner-wooden peg	
Distance from exclosure	-1m from exclosure fence	-1m from exclosure fence	
	-Exclosure fence stob 1m from SE	-Exclosure fence stob 1m from SW	
	corner, painted orange	corner, painted orange	
	-Exclosure fence 1m from NE	-Exclosure fence 1m from NW	
	corner, painted orange	corner, painted orange	

NOT TO SCALE

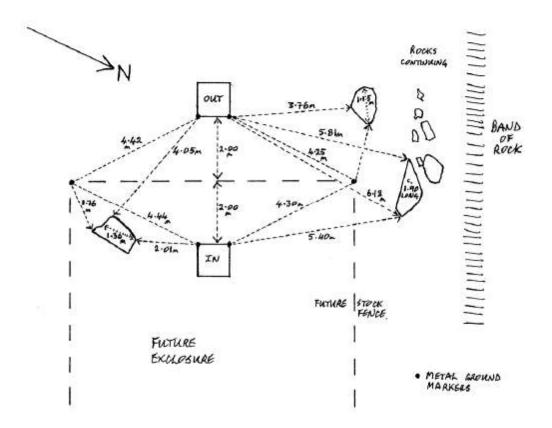
.....



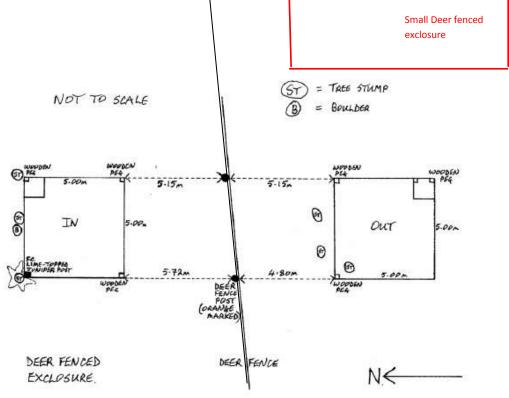
Site Reference number	05A		
Site Name	Silver Cove		
Location	Head of Silver Cove		
Quadrat reference	2 Quadrats 05A-IN-1x1 &	05B-OUT-1x1	
Grid Reference	NY 13225 11232		
Altitude	605m		
Size of Quadrat	1m x 1m		
Alignment of Quadrat	Parallel and 90° to SW side of exclo	Parallel and 90° to SW side of exclosure fence	
Location of pegs	05A-IN-1x1 05B-OUT-1x1		
	S corner-metal ground marker	N corner-metal ground marker	
	W corner-metal ground marker	E corner-metal ground marker	
	N corner- wooden peg	S corner- wooden peg	
	E corner- wooden peg	W corner- wooden peg	
Distance from exclosure	1.5m from SW side of exclosure fe	1.5m from SW side of exclosure fence	



Site Reference number	05B		
Site Name	Little Gowder Crag		
Location	East side of col between Little Gow	der Crag and Haycock	
Quadrat reference	2 Quadrats 05B-IN-1x1 &	05B-OUT-1x1	
Grid Reference	NY 14269 10888		
Altitude	715m		
Size of Quadrat	1m x 1m		
Alignment of Quadrat	Parallel and 90° to SW side of exclosure fence		
Location of pegs	05B-IN-1x1 S corner- wooden peg painted orange W corner- wooden peg painted orange	05B-OUT-1x1 N corner-metal ground marker E corner-metal ground marker	
Distance from exclosure	2m from SW side of exclosure fence		

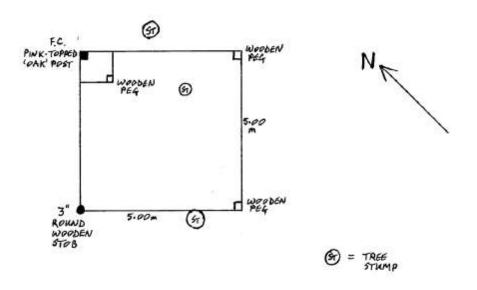


Site Reference number	06		
Site Name			
	Dubs Quarry		
Location			fenced exclosure below Dubs Quarry
Quadrat reference	4 Quadrats	06-IN-1x1	06-OUT-1x1
		06-IN-5x5	06-OUT-5x5
Grid Reference	NY 18479 127	81	
Altitude	273m		
Size of Quadrat	Two 1mx1m	& two 5mX5m	
Alignment of Quadrat	± N-S		
Location of pegs	06-IN-1x1		06-OUT-1x1
	NE corner-woo	den peg by tree	SE corner-orange wooden peg
	stump		NE corner- orange wooden peg
			SW corner & NW corner- no pegs
	06-IN-5x5		06-OUT-5x5
	SE corner- orange wooden peg		SE corner-orange wooden peg
	SW corner - ora	inge wooden peg	NE corner -orange wooden peg
	NE corner o	orange wooden	NW corner- orange wooden peg
	peg by tree stu	mp	SW corner-no peg
	NW corner- Jun	iper post	
Distance from exclosure	06-IN-1x1	–NE peg 10.15m	from orange painted deer fence post
	06-IN-5x5	–SE peg 5.15m fro	om orange painted deer fence post
		-SW peg 5.72m fr	om orange painted deer fence post
	06-OUT-1x1	06-OUT-1x1 - SE 10.15m from orange painted deer fence post	
	06-OUT-5x5	-SE peg 10.15m	from orange painted deer fence post
		-NW peg 4.80m f	rom orange painted deer fence post
		-NE peg5.15m fro	om orange painted deer fence post
		1	



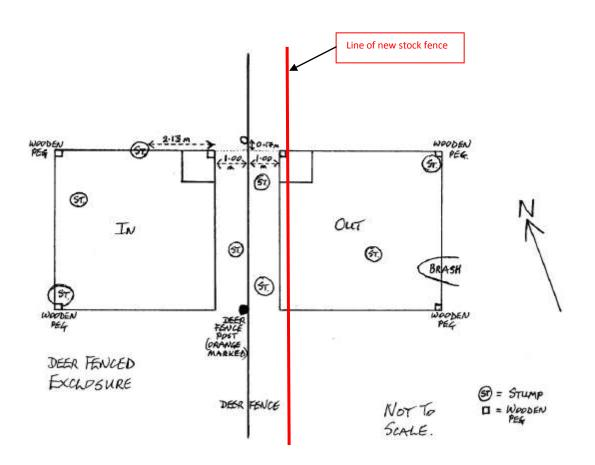
Road

Site Reference number	07		
Site Name	Upper valley south side		
Location	Planted area within upper valley s	outh of River Liza (not fenced)	
Quadrat reference	2 Quadrats 07-NoExcl-1x1 8	k 07-NoExcl-5x5	
Grid Reference	NY 18247 12635		
Altitude	242m		
Size of Quadrat	1m x 1m & 5m x 5m		
Alignment of Quadrat	NW-SE & NE-SW		
Location of pegs	07-NoExcl-1x1	07-NoExcl-5x5	
	S corner-orange wooden peg	W corner-3" orange round stob	
	N corner- orange wooden peg	E corner- orange wooden peg	
		S corner- orange wooden peg	
		N corner- orange wooden peg	
Distance from exclosure	Not applicable		
	1x1 is in N corner of 5m x5m quac	Irat	

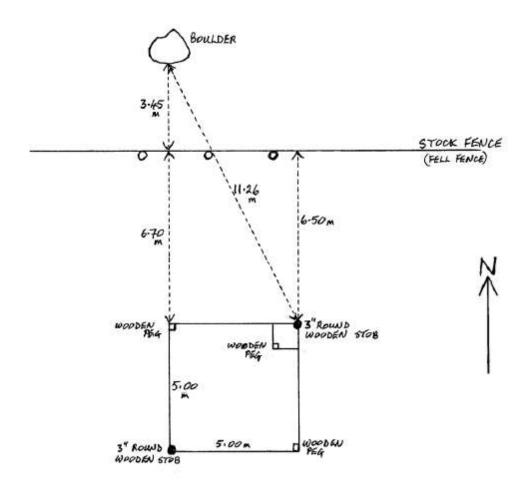


NOT TO SCALE

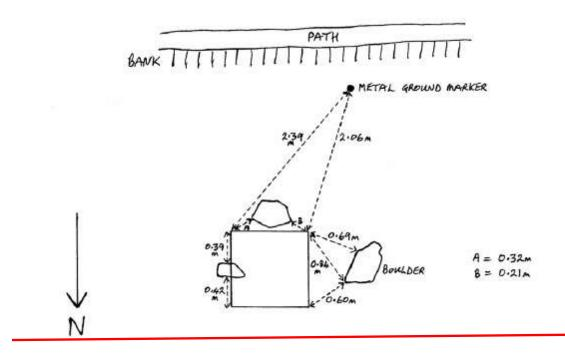
Site Reference number	08			
Site Name	River Liza Upper bend			
Location	•	Inside the prominent bend in the River Liza below top ford. Inside exclosure deer fence- clear felled area.		
Quadrat reference	4 Quadrats 08-IN-1x1 08-IN-5x5 08-OUT-1x1 08-OUT-5x5			
Grid Reference	NY 18900 12371			
Altitude	256m			
Size of Quadrat	Two 1mx1m & two 5mX5m	Two 1mx1m & two 5mX5m		
Alignment of Quadrat	Parallel and 90° to exclosure deer fe	nce		
Location of pegs	08-IN-1x1 08-IN-5x5			
	NE corner-orange wooden peg	NW corner- orange wooden peg		
	SE,SW,NW corners- no pegs	NE corner- orange wooden peg		
		SW corner- orange wooden peg		
	08-OUT-1x1	08-OUT-5x5		
	NW corner-orange wooden peg	NW corner- orange wooden peg		
	NE,SE,SW corners no pegs	NE corner- orange wooden peg		
		SE corner- orange wooden peg		
Distance from exclosure	1m from exclosure deer fence			



Site Reference number	09			
Site Name	Northern fell fence	Northern fell fence		
Location	Immediately below upper stock f	ence. Clear felled area not within deer		
	fence			
Quadrat reference	2 quadrats 09-NoExcl-1x1	& 09-NoExcl-5x5		
Grid Reference	NY 16951 13854			
Altitude	374m			
Size of Quadrat	1m x 1m & 5m x 5m			
Alignment of Quadrat	± N-S & E-W			
Location of pegs	09-NoExcl-1x1	09-NoExcl-5x5		
	NE corner-3" wooden stob painted	NE corner-3" wooden stob painted orange		
	orange	SW corner-3" wooden stob painted orange		
	SW corner –orange wooden peg	NW corner -orange wooden peg		
		SE corner -orange wooden peg		
Distance from exclosure	Not applicable			

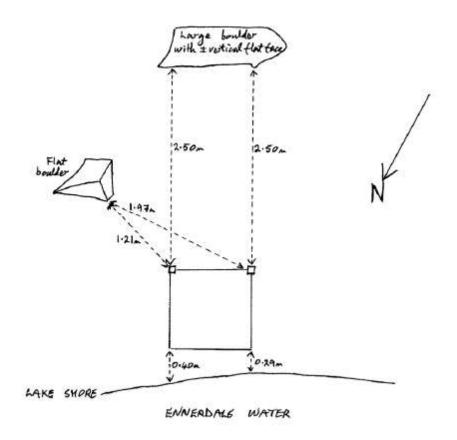


Site Reference number	10A
Site Name	Ennerdale Water Shore (cattle)
Location	SE shore of Ennerdale Water in area grazed by cattle
Quadrat reference	10A-Cattle-1x1
Grid Reference	NY12388 13863
Altitude	113m
Size of Quadrat	1m x 1m
Alignment of Quadrat	N-S, E-W
Location of pegs	No pegs or other markers placed for quadrat
Distance from exclosure	Not applicable



Ennerdale Water

Site Reference number	10B
Site Name	Ennerdale Water shore (No Cattle) –Now cattle!
Location	SE shore of Ennerdale Water. In area which was not grazed by cattle. Cattle recently introduced
Quadrat reference	10B-NoCattle-1x1
Grid Reference	NY12436 13870
Altitude	113m
Size of Quadrat	1m x 1m
Alignment of Quadrat	65 [°] -245° & 155°-335° magnetic
Location of pegs	ESE corner-wooden peg
	SSW corner-wooden peg
Distance from exclosure	Not applicable



6. Quadrat Recording Sheets

Date	17/07/2013	Grid Ref	NY12182 12191
Site No	01 IN	Altitude	632m
Site Name	Iron Crag	Photo No	1 - 3
Quadrat Size	1m x 1m		
Species		Cover	Average Height
Agrostis cani	na	4	
Calluna vulgo	aris	5	11.5cm
Carex pilulife	ra	7	9cm (lvs) 15.5cm (fls)
Deschampsia	ı flexuosa	3	
Empetrum ni	grum	3	5cm
Festuca ovin	a/rubra	5	10cm (lvs) 10-23cm (fls)
Galium saxat	ile	5	
Vaccinium m	yrtillus	2	
Vaccinium vitis idaea		3	4cm
Hypnum jutlandicum		4	
Racomitrium	languinosum	2	
Polytrichum	Commune/ P. formosum	2	
Cladonia		1	
Rare	1		
Sparse	2		

Sparse	2
Freq <4%	3
5-10%	4
11-25%	5
26-33%	6
34-50%	7
51-75%	8
76-90%	9
91-100%	10

Date	15/07/2013	Grid Ref	NY12176 12197
Site No	01 OUT	Altitude	632m
Site Name	Iron Crag	Photo No	4-5
Quadrat Size	1m x 1m		
Species		Cover	Average Height
Agrostis cani	na	4	6cm (lvs) 12cm (fls)
Calluna vulgo	aris	4	3.5cm
Carex pilulife	ra	7	7.5cm (lvs) 15cm (fls)
Empetrum ni	grum	1	
Festuca ovin	a/rubra	4	
Galium saxat	ile	5	
Nardus strict	a	2	15-20cm (lvs) 24-27cm (fls)
Vaccinium m	yrtillus	3	4cm
Vaccinium vi	tis idaea	3	4.5cm
Dicranum sco	oparium	1	
Hypnum jutlandicum		3	
Polytrichum commune/ P. formosum		2	
Racomitrium languinosum		2	
Cladonia spp		1	
Bare rock		1	
Rare	1		
Sparse	2		
Freq <4%	3		
5-10%	4		
11-25%	5		
26-33%	6		
34-50%	7		
51-75%	8		
76-90%	9		
91-100%	10		

Date	24/06/2013	Grid Ref	NY11965 13912
Site No	02 IN	Altitude	140m
Site Name	Side Wood	Photo No	6 - 8
Quadrat Size	5m x 5m		
		·	·
Species		Cover	Average Height
Anthoxanthun	n odoratum	4	29cm (lvs)
Betula pubesc	ens (tree)	1	
Blechnum spic	cant	1	
Deschampsia	flexuosa	8	14cm (lvs) 29cm (fls)
Dryopteris dila	ntata	1	
Fraxinus excel	sior (seedling)	1	
Galium saxati	le	4	
Hyacinthoides	non-scripta	1	
Oxalis acetose	ella	3	
Polypodium v	ulgare	1	
Pteridium aqu	ilinum	3	80cm
Quercus petraea (seedlings)		2	Range 15-110cm
Sorbus aucuparia (seedlings/saplings)		5	Range 20-700cm
Vaccinium my	rtillus	5	30cm
Dicranum sco	parium	1	
Hylocomium s	plendens	2	
Hypnum jutlaı	ndicum	1	
Mnium hornu	m	1	
Plagiothecium	undulatum	1	
Pleurozium sc	hreberi	1	
Rhytidiadelph	us loreus	8	
Sphagnum qu	inquefarium	3	
Thuidium tamariscinum		5	
Bazzania trilobata		1	
Scapania grac	ilis	1	
Rare	1	I	

Rare	T
Sparse	2
Freq <4%	3
5-10%	4
11-25%	5
26-33%	6
34-50%	7
51-75%	8
76-90%	9
91-100%	10

Date	24/06/2013	Grid Ref	NY11966 13911
Site No	02 OUT	Altitude	140m
Site No	Side Wood	Photo No	9 - 13
Quadrat Size			9-13
		Cover	Average Height
	Species Agrostis capillaris		Average neight
Anthoxanthui		6 4	
	cens (seedlings)	1	
Cirsium sp		1	
Conopodium I	maius	3	
	nnajus onogyna(seedling)	1	
Deschampsia		5	15cm (lvs) 32cm (fls)
Festuca ovina	-	2	
	lsior (seedlings)	2	
	· · · · · · · · · · · · · · · · · · ·		
Galium saxati		2	
Luzula multifl			
Oreopteris lin Oxalis acetos		1 5	
Potentilla ere		3	47
Pteridium aqu		2	47cm
Quercus petro		1	
•	aria (seedlings)	3	Range 5-6cm
Vaccinium my	/rtillus	5	10cm
A tui a h i una una	de d'acte esta	1	
Atrichium und		1	
Campylopus f		2	
Dicranum sco	•	1	
	um denudatum	2	
Hypnum jutla		1	
U .	urhynchium) praelongum	1	
Mylia taylorii		1	
Plagiotheciun		1	
Pleurozium sc		1	
	rommune/P.formosum	1	
Rhizomnium µ		1	
Rhytidiadelph		4	
, ,	nus squarrosus	1	
Sphagnum qu		3	
Thuidium tam	nariscinum	6	
Bazzania trilo		1	
Cephalozia bi		1	
Diplophyllum		1	
Scapania grad		2	
Scapania nem	norea	1	
Rock		3	
Bare ground		2	

Date	07/08/13	Grid Ref	NY 13030 13527
Site No	03 IN	Altitude	145m
Site Name	Silver Cove cattle open	Photo No	14-17
Quadrat Size	1m x1m		
Species		Cover	Average Height
Calluna vulga	ris	9	70cm
Deschampsia	flexuosa	2	
Galium saxati	le	2	
Picea sitchens	is	10(1sapling)	3m
Sorbus aucup	aria	5 (5 saplings)	2m
Vaccinium my	rtillus	4	30cm
Hypnum jutla	ndicum	3	
Plagiothecium	n undulatum	1	
Rhytidiadelph	us loreus	2	
Sphagnum qu	inquefarium	1	
Sphagnum russowii		1	
Lophocolea bi	dentata	1	
Scapania nemorea		1	
Rare	1	·	-

Rare	1
Sparse	2
Freq <4%	3
5-10%	4
11-25%	5
26-33%	6
34-50%	7
51-75%	8
76-90%	9
91-100%	10

Date	07/08/13	Grid Ref	NY13032 13526
Site No	03 OUT	Altitude	145m
Site Name	Silver Cove cattle grazing open	Photo No	18
Quadrat Size			
Species		Cover	Average Height
Agrostis cani	na	7	20cm (lvs). 53cm (fls)
Calluna vulgo	iris DEAD	5	
Carex binervi	S	1	17cm (lvs). 86cm (fls)
Deschampsia	flexuosa	6	9cm (lvs). 50cm (fls)
Dryopteris di	latata	1	
Galium saxat	ile	5	
Picea sitchen	sis	1(1 seedling)	43cm
Vaccinium m	yrtillus	4	
Dicranum mo	ijus	1	
Plagiotheciur	n undulatum	1	
Pleurozium se	chreberi	1	
Polytrichum commune/P. formosum		1	
Rhytidiadelphus loreus		5	
Thuidium tan	nariscinum	1	
Barbilophozia	a floerkei	1	
Diplophyllum	albicans	1	
Rock		1	
Rare	1		
Sparse	2		
Freq <4%	3		
5-10%	4		
11-25%	5		
26-33%	6		
34-50%	7		
51-75%	8		
76-90%	9		
91-100%	10		

Date	07/08/13	Grid Ref	NY 13249 13304
Site No	04 IN 5x5	Altitude	197m
Site No		Photo No	19-21
Quadrat Size	Silver cove cattle grazed site 5m x5m	PHOLO NO	19-21
Quadrat Size	3111 x 3111		
Species		Cover	Average Height
Agrostis canin	a a a a a a a a a a a a a a a a a a a	4	28cm (lvs). 60cm (fls)
Agrostis capill		5	30cm (lvs). 52cm (fls)
Anthoxanthur	n odoratum	2	
Calluna vulga	ris	2	
Deschampsia	flexuosa	8	14cm (lvs). 62cm (fls)
Dryopteris dila	atata	1	
Galium saxati	le	8	
Larix kaempfe	eri	1(1 large tree)	
Picea sitchens	is	3(4 seedlings)	Range 9-50cm
Pteridium aqu	ıilinum	1	
Sorbus aucup	aria	3(7 saplings)	Range 35-300cm
Vaccinium my	rtillus	6	30cm
Dicranum maj	ius	1	
Dicranum sco		1	
Hypnum jutlandicum		2	
Plagiothecium	n undulatum	3	
Pleurozium sc		2	
Polytrichum c	commune / P. formosum	1	
Pseudosclerop	oodium purum	2	
Rhytidiadelph	us loreus	2	
Rhytidiadelph	us squarrosus	3	
	lustre/papillosum	1	
Thuidium tam	ariscinum	1	
Barbilophozia	-	1	
Diplophyllum		1	
Lophocolea bi		1	
Scapania grac	Scapania gracilis		
Cladonia spp		1	
Bare Rock		1	
Wood		1	

Rare	1	26-33%	6
Sparse	2	34-50%	7
Freq <4%	3	51-75%	8
5-10%	4	76-90%	9
11-25%	5	91-100%	10

Date	07/08/13	Grid Ref	NY 13253 13306
Site No	04 OUT 5x5	Altitude	197m
Site Name	Silver cove cattle grazed site	Photo No	22 - 24
	Quadrat Size 5m x 5m		1
Species		Cover	Average Height
Agrostis canir	าด	4	
Agrostis capil		4	17cm (lvs). 46cm (fls)
Anthoxanthu		4	18cm (lvs). 45cm (fls)
Betula spp		1(1 seedling)	
Blechnum spi	cant	1	
Calluna vulga	ris	2	14cm
Carex pilulifer	ra	1	
Deschampsia	flexuosa	7	10cm (lvs). 63cm (fls)
Dryopteris dil	atata	1	
Festuca ovina	ı/ rubra	2	
Galium saxati	ile	7	
Oxalis acetos	ella	1	
Picea sitchens	sis	1(2 seedlings)	
Pteridium aqu	uilinum	2	
Sorbus aucuparia		3(8 seedlings)	Range 7-40cm
Vaccinium my	vrtillus	4	14cm
Campylopus f	lexuosus	2	
Dicranum ma	jus	2	
Hypnum jutla		4	
Plagiotheciun	n undulatum	3	
Pleurozium so		1	
	commune / P. formosum	2	
	podium purum	2	
	yllum elegans	1	
Rhytidiadelph		3	
	Rhytidiadelphus squarrosus		
Sphagnum palustre/ papillosum		1	
Sphagnum qu	Sphagnum quinquefarium		
Diplophyllum		1	
Scapania grad		1	
Scapania nem	norea	1	
Bare rock		3	

Rare	1	26-33%	6
Sparse	2	34-50%	7
Freq <4%	3	51-75%	8
5-10%	4	76-90%	9
11-25%	5	91-100%	10

	15/07/2013	Grid Ref	NY13225 11232
Site No	05A IN	Altitude	605m
Site Name	Silver Cove	Photo No	25 - 30
Quadrat Size	1m x 1m		
Species		Cover	Average Height
Agrostis canin	а	2	
Calluna vulgar	is	1	
Carex panicea		3	18.5cm (lvs) 32.5cm (fls)
Carex pilulifer	a	2	
Festuca ovina/	/rubra	2	
Nardus stricta		3	25-34cm
Narthecium ossifragum		5	22cm
Potentilla erecta		4	12.5cm
Trichophorum cespitosum		5	33.5cm
Vaccinium my	rtillus	1	
Pleurozium scl	hreberi	2	
Racomitrium languinosum		1	
Rhytidiadelphus loreus		1	
Sphagnum spp		1	

Rare	1
Sparse	2
Freq <4%	3
5-10%	4
11-25%	5
26-33%	6
34-50%	7
51-75%	8
76-90%	9
91-100%	10

Date	15/07/2013	Grid Ref	NY13221 11233
Site No	05A OUT	Altitude	605m
Site Name	Silvercove	Photo No	31 – 34
Quadrat Size	1m x 1m		
Species		Cover	Average Height
Agrostis canin	a	3	10cm (lvs) 19.5cm (fls)
Calluna vulga	ris	2	7cm
Carex panicea	1	3	
Festuca ovina	/rubra	3	14cm (lvs) 22cm (fls)
Galium saxatile		1	
Huperzia selago		2	
Nardus stricta		8	18cm (lvs) 23cm (fls)
Narthecium ossifragum		3	
Potentilla erec	cta	3	
Vaccinium my	rtillus	4	5cm
Hypnum jutla	ndicum	1	
Pleurozium sc	hreberi	1	
Polytrichum commune		1	
Sphagnum palustre/ papillosum		4	
Diplophyllum albicans		1	
<u> </u>			
Rare	1	1	

Rare	1
Sparse	2
Freq <4%	3
5-10%	4
11-25%	5
26-33%	6
34-50%	7
51-75%	8
76-90%	9
91-100%	10

Date	15/07/2013	Grid Ref	NY14269 10888
Site No	05B IN	Altitude	715m
Site Name	Little Gowder Crag	Photo No	35 – 40
Quadrat Siz	e 1m x 1m		
Species		Cover	Average Height
Deschamps	ia flexuosa	5	18cm (lvs) 32cm (fls)
Diphasiastr	um alpinum	3	7cm
Festuca ovi	na/rubra	4	17cm (lvs) 27cm (fls)
Galium sax	atile	1	
Potentilla e	recta	3	
Vaccinium ı	nyrtillus	3	11cm
Hypnum jut	landicum	1	
Polytrichum	n commune	8	13cm
Racomitriu	n languinosum	2	
Rhytidiadel	phus loreus	2	
Rock		0	
Rare	1		
Sparse	2		
Freq <4%	3		
5-10%	1		

5-10%	4
11-25%	5
26-33%	6
34-50%	7
51-75%	8
76-90%	9
91-100%	10

Altitude Photo No	715m 41 – 46
	41 - 46
Cover	Average Height
5	5cm (lvs) 6cm (fls)
4	2cm
5	5cm (lvs) 11cm (fls)
4	
3	3cm
4	
5	3.5cm
2	
2	
4	
1	
•	· ·
	4 5 4 3 4 5 5 2 2 2 4

Sparse	2
Freq <4%	3
5-10%	4
11-25%	5
26-33%	6
34-50%	7
51-75%	8
76-90%	9
91-100%	10

Date	07/08/13			Grid	Ref	NY 18479 12781
Site No		06 IN			ude	273m
Site Name	Dubs Quarry				to No	47
Quadrat Size		' Y		1.110		
Species				Cov	er	Average Height
Agrostis capi	llaris			4		23cm (lvs). 43cm (fls)
Calluna vulge	aris			3		35cm
Carex binerv	is			2		
Deschampsic	a cespitosa			1		
Deschampsic				4		67cm (fls)
Fern sp (ored	pteris?)			1		
Festuca ovin	a/rubra			4		15cm (lvs). 34cm (fls)
Galium saxa	tile			4		
Vaccinium m	yrtillus			4		12cm
Hypnum jutle	andicum			2		
Kinbergia (Eu	ırhynchium) p	raelongum		2		
Polytrichum	commune/P. f	formosum		4		
Rare	1	26-33%	6			
Sparse	2	34-50%	7	7		
Freq <4%	3	51-75%	8			
5-10%	4	76-90%	9			
11-25%	5	91-100%	10			

Date	07/08/13			Grid	l Ref	NY 18479 12781
Site No	06 IN			_	tude	273m
Site Name	Dubs Quar	rv			to No	48 – 52
Quadrat Size		, y				
Quadrationzo						
Species				Cov	er	Average Height
Agrostis cani	na			6		14cm (lvs). 51cm (fls)
Agrostis capi				5		23cm (lvs). 49cm (fls)
Betula spp				2		
Blechnum sp	icant			1		
Calluna vulgo				6		38cm
Carex binerv				4		34cm (lvs). 102cm (fls)
Carex panice	a			3		
Chamerion a				2		
Cirsium palus				2		
Deschampsid				7		16cm (lvs). 50cm (fls)
Deschampsic				7		30cm (lvs). 88cm (fls)
Dryopteris di	litata			1		
Festuca ovin	a /rubra			2		
Galium saxat	tile			4		
Holcus lanat	IS			3		
Juncus effusi	IS			2		
Juncus squar	rosus			1		
Juniperus col	nmunis (plant	ted)		2		
Luzula multif	lora			3		
Oreopteris lii	nbosperma			2		
Potentilla ere	ecta			3		
Salix spp (pla	nted)			2		
Sorbus aucu	paria			1 (19	seedling)	
Vaccinium m	yrtillus			2		
Campylopus	flexuosus			1		
Campylopus				1		
Hypnum jutle				5		
	Eurhynchium)	praelongum		2		
Pleurozium schreberi			1			
Polytrichum commune/P. formosum			5			
Rhytidiadelphus squarrosus			2			
- .			-			
Tree stumps			3			
Rock				1		
Rare	1	26-33%	6			
Sparse	2	34-50%	7			
Freq <4%	3	51-75%	8			
5-10%	4	76-90%	9			
11-25%	5	91-100%	10			

Date	07/08/13	Grid Ref	NY 18473 12764
Site No	06 OUT	Altitude	273m
Site Name	Dubs Quarry	Photo No	53 - 54
Quadrat Size	1m x 1m		
Species		Cover	Average Height
Agrostis canin	a	5	23cm (lvs). 45cm (fls)
Agrostis capill	aris	5	
Carex binervis		5	22cm(lvs). 58cm (fls)
Deschampsia	flexuosa	5	13cm(lvs) . 58cm (fls)
Dryopteris dili	tata	1	
Festuca ovina/rubra		2	
Galium saxatile		6	
Holcus lanatus	s	2	
Juncus squarre	osus	2	20cm (lvs). 39cm (fls)
Hypnum jutlaı	ndicum	2	
Polytrichum commune/P. formosum		3	
Rhytidiadelphus squarrosus		2	
Rare	1	·	
Sparse	2		

Sparse	2
Freq <4%	3
5-10%	4
11-25%	5
26-33%	6
34-50%	7
51-75%	8
76-90%	9
91-100%	10

Date	07/08/13	Grid Ref	NY 18473 12764
Site No	Q06 OUT	Altitude	273m
		Photo No	55 – 57
Site Name	Dubs Quarry	Photo No	55-57
Quadrat Size	5m x 5m		
Species		Cover	Average Height
Agrostis cani	na	5	
Agrostis cani Agrostis capi		4	
Anthoxanthu		2	
Betula spp		1(1 seedling)	
Blechnum sp	icant	1	
Calluna vulgo		5	35cm
Carex binervi		5	
Cirsium palus		1	
Deschampsia		1	
Deschampsia		8	16cm (lvs). 51cm (fls)
Dryopteris bo		1	
Dryopteris di		1	
Festuca ovin		3	
Galium saxat	ile	7	
Holcus lanati	IS	3	
Juncus effusi	IS	1	88cm
Juncus squar	rosus	1	
Oreopteris lir	nbosperma	1	
Picea sitchen	sis	3(1 sapling)	2m
Potentilla ere	ecta	3	
Sorbus aucup		1 (2 seedlings)	
Vaccinium m	yrtillus	2	
Campylopus		1	
Campylopus	-	1	
Hypnum jutla		5	
	commune/P. formosum	3	
Rhytidiadelpl		3	
Rhytidiadelpl	hus squarrosus	1	
Rock		1	
Tree stumps and brash		4	
Rare	1		
Sparse	2 3		
Freq <4% 5-10%	4		
5-10% 11-25%	5		
26-33%	6		
34-50%	7		
51-75%	8		
21-12/0	0		

76-90%

91-100%

9

10

Date	13/08/2013	Grid Ref	NY 18247 12635
Site No	07 No Excl	Altitude	242m
Site Name	Upper Valley South Side	Photo No	58 - 61
Quadrat Size	5m x 5m		
Quantatorizo			
Species		Cover	Average Height
Agrostis canin	a	4	
Agrostis capill	aris	5	42cm (fls), 10cm (lvs)
Calluna vulgar	ris	5	19cm
Carex binervis		1	
Carex pilulifer	a	1	
Deschampsia	cespitosa	2	
Deschampsia j	flexuosa	8	65cm (fls), 12cm (lvs)
Dryopteris dili	tata	1	
Erica cinerea		2	
Festuca ovina,	/ rubra	3	
Galium saxati	le	3	
Holcus lanatus	S	1	
Juncus effusus		1	
Juncus squarro	osus	4	
Luzula multifle	ora	3	
Picea sitchens	is	3(4 saplings)	20-200cm
Potentilla erec	cta	1	
Quercus petra	ea (planted)	2(4 saplings)	10-30cm
Campylopus fl	lexuosus	2	
Hypnum jutlar	ndicum	2	
Plagiothecium	nundulatum	1	
Polytrichum co	ommune	4	
Rhytidiadelph	us squarrosus	3	
Diplophyllum	albicans	1	
Lepidozia reptans		1	
Nowellia curvifolia		1	
Rock		1	
Tree Stumps		1	

Rare	1	26-33%	6
Sparse	2	34-50%	7
Freq <4%	3	51-75%	8
5-10%	4	76-90%	9
11-25%	5	91-100%	10

Date	13/08/2013	Grid Ref	NY 18247 12635
Site No	07 NoExcl	Altitude	242m
Site Name	Upper Valley South Side	Photo No	62
Quadrat Size			
	-		
Species		Cover	Average Height
Agrostis cani	na	4	
Agrostis capi	llaris	5	40cm (fls), 14cm (lvs)
Calluna vulgo	aris	5	25cm
Deschampsia	ı cespitosa	5	98cm (fls), 37cm (lvs)
Deschampsia flexuosa		7	55cm (fls), 13cm (lvs)
Festuca ovina/ rubra		2	
Galium saxatile		2	
Holcus lanatus		1	
Juncus squarrosus		3	
Vaccinium m	yrtillus	1	
Polytrichum	commune/P. formosum	3	
Rhytidiadelphus squarrosus		3	
Rare	1	·	
Sparse	2		

2
3
4
5
6
7
8
9
10

Date	13/08/2013	Grid Ref	NY 18900 12371
Site No	08 IN	Altitude	256m
Site Name	River Liza Upper Bend	Photo No	63 – 66
Quadrat Size	1m x 1m		
Species		Cover	Average Height
Agrostis capill	laris	4	45cm (fls), 21cm (lvs)
Deschampsia	flexuosa	4	56cm (fls), 20cm (lvs)
Luzula multifle	ora	2	
Molinia caeru	lea	5	82cm (fls), 52cm(lvs)
Nardus stricta	1	3	
Vaccinium my	rtillus	1	
Hypnum jutla	ndicum	7	
Polytrichum c	ommune	4	
Sphagnum po	alustre / papillosum	1	
Rare	1		

T
2
3
4
5
6
7
8
9
10

Date	13/08/2013	Grid Ref	NY 18900 12371
Site No	08 IN	Altitude	256m
Site Name	River Liza Upper Bend	Photo No	67 - 69
Quadrat Size	5m x 5m		
Quantaronzo			
Species		Cover	Average Height
Agrostis canin	a	4	75cm (fls), 28cm(lvs)
Agrostis capille	aris	4	40cm (fls), 7cm (lvs)
Betula spp		3 several saplings	
Calluna vulgar	is	5	45cm
Carex binervis		3	114cm (fls), 18cm (lvs)
Carex pilulifera	2	1	
Chamerion ang	gustifolium	1	
Deschampsia f	lexuosa	8	
Dryopteris dilit		1	
Festuca ovina/		4	
Festuca vivipa	ra	2	
Galium saxatil	е	2	
Juncus squarro		2	
Luzula multifle		3	
Molinia caerul	еа	2	
Nardus stricta		1	
Picea sitchensi		4(3 saplings)	200cm
Pinus sylvestris		2(2 saplings)	100-200cm
Vaccinium my	rtillus	1	
	·		
Atrichum undu		1	
Campylopus fl		1	
Campylopus in		1	
Dicranum scop		1	
Hylocomium s		3	
Hypnum jutlar		4	
Plagiothecium		1	
Pogonatum ur	-	1	
	ommune/ formosum	4	
Pseudotaxiphy		1	
Rhytidiadelphus squarrosus Sphagnum palustre/ papillosum		1	
spriagnum par		1	
Dinlonhyllum	alhicans	1	
Diplophyllum albicans Lophocolea bidentata		1	
Cladonia spp		1	
Bare Rock		1	
Tree stumps		1	

Date	13/08/2013	Grid Ref	NY 18900 12371
Site No	08 OUT	Altitude	256m
Site Name	River Liza Upper Bend	Photo No	70 – 71
Quadrat Size	1m x1m		
Species		Cover	Average Height
Agrostis canin	a	3	
Agrostis capill	laris	3	
Calluna vulga	ris	3	7cm
Carex binervis	;	2	
Carex echinata		4	
Carex panicea		4	
Deschampsia	flexuosa	5	11cm (lvs), 46cm(fls)
Fern spp		1	
Galium saxati	le	2	
Luzula multifle	ora	2	
Potentilla erec	cta	1	
Polytrichum commune/ P. formosum		3	
Hypnum jutlandicum		1	
Campylopus flexuosus		1	
Rare	1		

Rare	1
Sparse	2
Freq <4%	3
5-10%	4
11-25%	5
26-33%	6
34-50%	7
51-75%	8
76-90%	9
91-100%	10

Date	13/08/2013	Grid Ref	NY 18900 12371
Site No	08 OUT	Altitude	256m
Site Name	River Liza Upper Bend	Photo No	72 – 77
Quadrat Size	• •		
Species		Cover	Average Height
Agrostis canii	na	4	
Agrostis capil	llaris	5	29cm (fls), 10cm(lvs)
Calluna vulga	ıris	3	
Carex binervis	s	4	
Carex echinat	ta	1	
Carex paniced	2	3	
Deschampsia	flexuosa	5	45cm (fls), 10cm (lvs)
Digitalis purp		1	
Dryopteris bo	orreri	1	
Dryopteris dil	litata	1	
Festuca ovinc	n / rubra	3	
Galium saxat	ile	1	
Juncus squari	rosus	3	
Luzula multifi	lora	2	
Nardus stricte	a	1	
Picea sitchen	sis	2(2 saplings)	30-150cm
Potentilla ere	cta	2	
Salix spp		1	
Vaccinium my	yrtillus	2	17cm
Campylopus	flexuosus	2	
Campylopus i	introflexus	1	
Dicranum sco	pparium	3	
Hypnum jutla	Indicum	4	
Polytrichum c	commune/P. formosum	4	
Rhytidiadelph	nus loreus	1	
Rhytidiadelphus squarrosus		4	
Sphagnum in	undatum	1	
Lophocolea b	identata	1	
Bare Ground		1	
Tree stump/ I	brash	4	
Rock		1	

Rare	1	26-33%	6
Sparse	2	34-50%	7
Freq <4%	3	51-75%	8
5-10%	4	76-90%	9
11-25%	5	91-100%	10

51-75%

76-90%

91-100%

8

9 10

Date	13/08/2013	Grid Ref	NY 16951 13854
Site No	09 No Excl	Altitude	374m
Site Name	Northern Fell Fence	Photo No	78 – 79
Quadrat Size	1m x 1m		
Species		Cover	Average Height
Agrostis capi	llaris	4	
Anthoxanthu	m odoratum	5	32cm (fls), 12cm (lvs)
Calluna vulgo	nris	1	
Carex binervi	5	5	56cm (fls) , 17cm (lvs)
Deschampsia	flexuosa	5	43cm (fls) 12cm (lvs)
Digitalis purp	ourea	1	
Festuca ovind	a/ rubra	5	12cm (fls), 10cm (lvs)
Galium saxat	ile	3	
Holcus lanatu	IS	2	
Vaccinium m	yrtillus	1	
Dicranella he	teromalla	2	
Hylocomium	splendens	3	
Hypnum jut	landicum	2	
Pogonatum ι	ırnigerum	2	
Polytrichum d	commune	1	
Rhytidiadelpl	nus squarrosus	4	
Bare Ground		4	
Rock		1	
Rare	1		
Sparse	2		
Freq <4%	3		
5-10%	4		
11-25%	5		
26-33%	6		
34-50%	7		
	0		

Site No09 NoExclAltitude374mSite NameNorthern Fell FencePhoto No80 - 83Quadrat Size5m × 5mSpeciesCoverAverage HeightAgrostis canina4Agrostis capillaris721cm (fir), 12cm (lvs)Anthoxanthum odoratum4Carex binervis2Carex binervis2Cerastium fontanum1Deschampsia flexuosa744cm (fir), 12cm (lvs)Digitalis purpurea1Festuca ovina/rubra420cm (fir),9cm (lvs)Galum saxatile744cm (fir),9cm (lvs)Juncus effusus37pcmJuncus squarrosus1Luzula multiflora2Campylopus flexuosus1Campylopus flexuosus1Campylopus flexuosus1Campylopus flexuosus1Campylopus flexuosus1Campylopus flexuosus1Pogonatum unigerum1Pogonatum unigerum1Polytrichum juniperinum1Polytrichum juniperinum2Rhytidiadelphus loreus2Bare Ground1Rocks3Sate Siround1Rocks3	Data	12/08/2012		NV 16051 12954
Site NameNorthern Fell FencePhoto No80 - 83Quadrat Size5m × 5mSpeciesCoverAverage HeightAgrostis canina4Agrostis canina4Agrostis canina4Carex binervis2Carex binervis2Cerastium fontanum1Deschampsia flexuosa744cm (flr), 12cm (lvs)Galuna vulgaris422Cerastium fontanum1Deschampsia flexuosa744cm (flr), 12cm (lvs)Galium saxatile7Holcus lanatus1Juncus efgusus3Juncus efgusus3Juncus efgusus1Luzula multiflora2Nardus stricta1Rumex acetosella4Vaccinium myrtillus3Dicranella heteromalla1Hyppung jetxuosus1Dicranella heteromalla1Hyppung jutandicum1Polytrichum commune4Polytrichum juniperinum1Rhytidiadelphus loreus2Rhytidiadelphus loreus5Bare Ground1Rocks3State3Rocks3State3State3State3Additionella heteronalla1Additionella heteronalla1Additionella heteronalla1Additionella heteronalia1Roticial acella heteronalia1<	Date Site No.	13/08/2013	Grid Ref	NY 16951 13854
Quadrat SizeSm x SmSpeciesCoverAverage HeightAgrostis capillaris721cm (ftr), 12cm (lvs)Anthoxanthum odoratum4Calluna vulgaris49cmCarex binervis2Carex binervis2Carex binervis2Carex binervis1Deschampsia flexuosa744cm (ftr), 12cm (lvs)Digitalis purpurea1Festuca ovina/rubra4Galium saxattile7Holcus lanatus1Juncus effusus3Juncus squarrosus1Luzula multiflora2Vaccinium myrtillus3Campylopus flexuosus1Dicanella heteromalla1Pagonatum unigerum1Pagonatum unigerum1Polytrichum commune4Polytrichum commune2Rhytidiadelphus loreus2Campylopus flexuosus1Campylopus flexuosus1Campylopus introflexus1Polytrichum splendens4Polytrichum splendens4Polytrichum splendens2Cladonia spp2Cladonia spp2Campylopus flexuosus2Campylopus flexuosus1Campylopus flexuosus1Campylopus flexuosus1Campylopus flexuosus2Campylopus flexuosus2Campylopus flexuosus2Campylopus flexuosus3Campylopus flexuosus3				
SpeciesCoverAverage HeightAgrostis canina44Agrostis capillaris721cm (fir), 12cm (lvs)Anthoxanthum odoratum46Calluao vulgaris49cmCarex binervis26Cerastium fontanum11Deschampsia flexuosa744cm (fir), 12cm (lvs)Digitalis purpurea17Festuca ovina/rubra420cm (fir),9cm (lvs)Galium saxatile71Holcus lanatus11Juncus effusus379cmJuncus squarrosus11Luzula multiflora21Nardus stricta11Rumex acetosella41Vaccinium myrtillus31Dioranella heteromalla11Pogonatum unigerum11Polytrichum commune42Polytrichum juitlandicum11Polytrichum splendens21Rhytidiadelphus loreus21Campologus stricta21Bare Ground11Rocks33			Photo No	80 - 83
Agrostis canina4Agrostis capillaris721cm (fir), 12cm (lvs)Anthoxanthum odoratum4Calluna vulgaris49cmCarex binervis2Cerastium fontanum1Deschampsia flexuosa744cm (fir), 12cm (lvs)Digitalis purpurea1Festuca ovina/rubra420cm (fir),9cm (lvs)Galium saxatile71Holcus lanatus11Juncus effusus379cmJuncus squarrosus11Luzula multiflora21Campylopus flexuosus11Campylopus flexuosus11Dicronella heteromalla11Pogonatum urnigerum11Polytrichum commune42Rhytidiadelphus loneus21Campulopus flexuosus21Campylopus flexuosus11Campylopus flexuosus11Campylopus guarrosus11Dicronella heteromalla11Polytrichum jutidadicum11Polytrichum splendens41Polytrichum juniperinum11Rhytidiadelphus loneus22Rhytidiadelphus loneus22Rhytidiadelphus squarrosus51Cladonia spp22Cardonia spp22Bare Ground11Rocks33Cample heteromal1Cl	Quadrat Size	5m x 5m		
Agrostis canina4Agrostis capillaris721cm (fir), 12cm (lvs)Anthoxanthum odoratum4Calluna vulgaris49cmCarex binervis2Cerastium fontanum1Deschampsia flexuosa744cm (fir), 12cm (lvs)Digitalis purpurea1Festuca ovina/rubra420cm (fir),9cm (lvs)Galium saxatile71Holcus lanatus11Juncus effusus379cmJuncus squarrosus11Luzula multiflora21Campylopus flexuosus11Campylopus flexuosus11Dicronella heteromalla11Pogonatum urnigerum11Polytrichum commune42Rhytidiadelphus loneus21Campulopus flexuosus21Campylopus flexuosus11Campylopus flexuosus11Campylopus guarrosus11Dicronella heteromalla11Polytrichum jutidadicum11Polytrichum splendens41Polytrichum juniperinum11Rhytidiadelphus loneus22Rhytidiadelphus loneus22Rhytidiadelphus squarrosus51Cladonia spp22Cardonia spp22Bare Ground11Rocks33Cample heteromal1Cl	Creatian		Cover	Average Usight
Agrostis capillaris721cm (fir), 12cm (lvs)Anthoxanthum odoratum4Calluna vulgaris49cmCarex binervis2Carex binervis1Deschampsia flexuosa744cm (fir), 12cm (lvs)Digitalis purpurea1Festuca ovina/rubra420cm (fir),9cm (lvs)Galium saxatile7Holcus lanatus1Juncus effusus379cmJuncus squarrosus1Luzula multiflora2Nardus stricta1Rumex acetosella4Vaccinium myrtillus3Dicronella heteromolla1Hylponum junlandicum1Polytrichum commune4Polytrichum squarrosus1Campylopus flexuosus1Campylopus flexuosus2Campylopus flexuosus2Campylopus flexuosus2Campylopus flexuosus1Campylopus flexuosus1Campylopus flexuosus2				Average Height
Anthoxanthum odoratum4Calluna vulgaris4Calluna vulgaris2Carex binervis2Cerastium fontanum1Deschampsia flexuosa7Value44cm (ftr), 12cm (lvs)Digitalis purpurea1Festuca ovina/rubra420cm (ftr),9cm (lvs)Galium saxatile7Holcus lanatus1Juncus effusus3Juncus squarrosus1Luzula multiflora2Nardus stricta1Rumex acetosella4Vaccinium myrtillus3Campylopus flexuosus1Dicranella heteromalla1Hylocomium splendens4Hypomu jutlandicum1Polytrichum commune4Polytrichum squarrosus2Cladonia spp2Cladonia spp2Cladonia spp2Bare Ground1Rocks3Area3	-			
Calluna vulgaris49cmCarex binervis2Cerastium fontanum1Deschampsia flexuosa744cm (fir), 12cm (lvs)Digitalis purpurea1Festuca ovina/rubra420cm (fir),9cm (lvs)Galium saxatile7Holcus lanatus1Juncus effusus3Juncus squarrosus1Luzula multiflora2Nardus stricta1Rumex acetosella4Vaccinium myrtillus3Dicranella heteromalla1Polytrichum commune4Polytrichum commune4Polytrichum jurigerium1Rhytidiadelphus loreus5Cladonia spp2Cladonia spp2Bare Ground1Rocks3Bare Ground1Rocks3				21cm (flr), 12cm (lvs)
Carex binervis2Cerastium fontanum1Deschampsia flexuosa744cm (flr), 12cm (lvs)Digitalis purpurea1Festuca ovina/rubra420cm (flr),9cm (lvs)Galium saxatile7Holcus lanatus1Juncus effusus379cmJuncus squarrosus1Luzula multiflora2Nardus stricta1Rumex acetosella4Vaccinium myrtilus3Dioranella heteromalla1Polytrichum commune4Polytrichum commune4Polytrichum juniperinum1Rhytidiadelphus squarrosus2Cadonia spp2Calonia span1Polytrichum squarrosus1Luzula multiflora2Luzula multiflora3Samplopus flexuosus1Campylopus flexuosus1Locanella heteromalla1Hylocomium splendens4Polytrichum commune4Polytrichum squarrosus2Lanature2Lanature2Rhytidiadelphus squarrosus5Lanature2Lanature2Lanature1Rocks3Samplopus1				
Cerastium fontanum1Deschampsia flexuosa744cm (fir), 12cm (lvs)Digitalis purpurea1Festuca ovina/rubra420cm (fir),9cm (lvs)Galium saxatile7Holcus lanatus1Juncus effusus379cmJuncus squarrosus1Luzula multiflora2Nardus stricta1Rumex acetosella4Vaccinium myrtillus3Campylopus flexuosus1Dicranella heteromalla1Hyponu murgerum1Polytrichum commune4Polytrichum squarrosus2Campylopus squarrosus1Campylopus stroflexus1Dicranella heteromalla1Hypont untigerum1Polytrichum squarrosus2Rhytidiadelphus loreus2Rhytidiadelphus squarrosus5Cladonia spp2Cladonia spp2Bare Ground1Rocks3				9cm
Deschampsia flexuosa744cm (fir), 12cm (lvs)Digitalis purpurea1Festuca ovina/rubra420cm (fir),9cm (lvs)Galium saxatile7Holcus lanatus1Juncus effusus379cmJuncus squarrosus1Luzula multiflora2Nardus stricta1Rumex acetosella4Vaccinium myrtillus3Campylopus flexuosus1Dicranella heteromalla1Hypomi jutilandicum1Pogonatum urnigerum1Polytrichum commune4Polytrichum squarrosus2Campplopus flexuosus211Campylopus flexuosus111Pogonatum urnigerum1Polytrichum commune4Polytrichum splendens2Rhytidiadelphus loreus2Cladonia spp2Campude3Sare Ground1Rocks3				
Digitalis purpurea1Festuca ovina/rubra420cm (fir),9cm (lvs)Galium saxatile71Holcus lanatus11Juncus effusus379cmJuncus squarrosus11Luzula multiflora21Rumex acetosella41Vaccinium myrtillus31Campylopus flexuosus11Dicranella heteromalla11Hypomi jutiandicum11Polytrichum commune41Polytrichum juniperinum11Rhytidiadelphus loreus21Cladonia spp21Bare Ground11Rocks31Rocks31Rocks31Rocks31Rocks31Rocks31Rocks31Rocks31Rocks31Rocks31Rocks31Rocks31Rocks31				
Festuca ovina/rubra420cm (flr),9cm (lvs)Galium saxatile7Holcus lanatus1Juncus effusus3Juncus squarrosus1Luzula multiflora2Nardus stricta1Rumex acetosella4Vaccinium myrtillus3Campylopus flexuosus1Dicranella heteromalla1Hypnum jutlandicum1Polytrichum commune4Polytrichum juniperinum1Rhytidiadelphus squarrosus2Cladonia spp2Cladonia spp2Bare Ground1Rocks3Sonda1Rocks3				44cm (flr), 12cm (lvs)
Galium saxatile7Holcus lanatus1Juncus effusus3Juncus squarrosus1Luzula multiflora2Nardus stricta1Rumex acetosella4Vaccinium myrtillus3Campylopus flexuosus1Dicranella heteromalla1Hypom jutlandicum1Polytrichum commune4Polytrichum squarrosus2Campylopus flexuosus1Campylopus flexuosus1Dicranella heteromalla1Hypnum jutlandicum1Polytrichum commune4Polytrichum squarrosus2Cladonia spp2Caronud1Reks3				
Holcus lanatus1Juncus effusus379cmJuncus squarrosus11Luzula multiflora21Nardus stricta11Rumex acetosella41Vaccinium myrtillus31Campylopus flexuosus11Campylopus introflexus11Dicranella heteromalla11Hyponi jutlandicum11Pogonatum urnigerum11Polytrichum commune41Polytrichus loreus21Rhytidiadelphus loreus51Cladonia spp21Bare Ground11Rocks33				20cm (flr),9cm (lvs)
Juncus effusus379cmJuncus squarrosus1ILuzula multiflora2INardus stricta1IRumex acetosella4IVaccinium myrtillus3ICampylopus flexuosus1ICampylopus introflexus1IDicranella heteromalla1IHylocomium splendens4IPogonatum urnigerum1IPolytrichum commune4IPolytrichum juniperinum1IRhytidiadelphus loreus5ICladonia spp2IBare Ground1IRocks3I		-		
Juncus squarrosus1Luzula multiflora2Nardus stricta1Rumex acetosella4Vaccinium myrtillus3Campylopus flexuosus1Campylopus introflexus1Dicranella heteromalla1Hylocomium splendens4Hypnum jutlandicum1Polytrichum commune4Polytrichum juniperinum1Rhytidiadelphus loreus5Cladonia spp2Bare Ground1Rocks3				
Luzula multiflora2Nardus stricta1Rumex acetosella4Vaccinium myrtillus3Campylopus flexuosus1Campylopus introflexus1Dicranella heteromalla1Hylocomium splendens4Hypnum jutlandicum1Polytrichum commune4Polytrichum juniperinum1Rhytidiadelphus loreus2Rhytidiadelphus squarrosus5Cladonia spp2Bare Ground1Rocks3			3	79cm
Nardus stricta1Rumex acetosella4Vaccinium myrtillus3Campylopus flexuosus1Campylopus introflexus1Dicranella heteromalla1Hylocomium splendens4Hypnum jutlandicum1Pogonatum urnigerum1Polytrichum commune4Polytrichum juniperinum2Rhytidiadelphus squarrosus5Cladonia spp2Bare Ground1Rocks3	Juncus squarr	osus	1	
Rumex acetosella4Vaccinium myrtillus3Campylopus flexuosus1Campylopus introflexus1Dicranella heteromalla1Hylocomium splendens4Hypnum jutlandicum1Pogonatum urnigerum1Polytrichum commune4Polytrichum juniperinum1Rhytidiadelphus loreus2Rhytidiadelphus squarrosus5Cladonia spp2Bare Ground1Rocks3	Luzula multifle	ora	2	
Vaccinium myrtillus3Campylopus flexuosus1Campylopus introflexus1Dicranella heteromalla1Hylocomium splendens4Hypnum jutlandicum1Pogonatum urnigerum1Polytrichum commune4Polytrichum juniperinum1Rhytidiadelphus loreus2Cladonia spp2Bare Ground1Rocks3	Nardus stricta	1	1	
Campylopus flexuosus1Campylopus introflexus1Dicranella heteromalla1Hylocomium splendens4Hypnum jutlandicum1Pogonatum urnigerum1Polytrichum commune4Polytrichum juniperinum1Rhytidiadelphus loreus2Rhytidiadelphus squarrosus5Cladonia spp2Bare Ground1Rocks3	Rumex acetos	ella	4	
Campylopus introflexus1Dicranella heteromalla1Hylocomium splendens4Hypnum jutlandicum1Pogonatum urnigerum1Polytrichum commune4Polytrichum juniperinum1Rhytidiadelphus loreus2Rhytidiadelphus squarrosus5Cladonia spp2Bare Ground1Rocks3	Vaccinium my	rtillus	3	
Campylopus introflexus1Dicranella heteromalla1Hylocomium splendens4Hypnum jutlandicum1Pogonatum urnigerum1Polytrichum commune4Polytrichum juniperinum1Rhytidiadelphus loreus2Rhytidiadelphus squarrosus5Cladonia spp2Bare Ground1Rocks3				
Dicranella heteromalla1Hylocomium splendens4Hypnum jutlandicum1Pogonatum urnigerum1Polytrichum commune4Polytrichum juniperinum1Rhytidiadelphus loreus2Rhytidiadelphus squarrosus5Cladonia spp2Bare Ground1Rocks3			1	
Hylocomium splendens4Hypnum jutlandicum1Pogonatum urnigerum1Polytrichum commune4Polytrichum juniperinum1Rhytidiadelphus loreus2Rhytidiadelphus squarrosus5Cladonia spp2Bare Ground1Rocks3	Campylopus ii	ntroflexus	1	
Hypnum jutlandicum1Pogonatum urnigerum1Polytrichum commune4Polytrichum juniperinum1Rhytidiadelphus loreus2Rhytidiadelphus squarrosus5Cladonia spp2Bare Ground1Rocks3	Dicranella het	eromalla	1	
Pogonatum unigerum1Polytrichum commune4Polytrichum juniperinum1Rhytidiadelphus loreus2Rhytidiadelphus squarrosus5Cladonia spp2Bare Ground1Rocks3	Hylocomium s	splendens	4	
Polytrichum commune4Polytrichum juniperinum1Rhytidiadelphus loreus2Rhytidiadelphus squarrosus5Cladonia spp2Bare Ground1Rocks3	Hypnum jutla	ndicum	1	
Polytrichum juniperinum1Rhytidiadelphus loreus2Rhytidiadelphus squarrosus5Cladonia spp2Bare Ground1Rocks3	Pogonatum u	rnigerum	1	
Rhytidiadelphus loreus2Rhytidiadelphus squarrosus5Cladonia spp2Bare Ground1Rocks3	Polytrichum c	ommune	4	
Rhytidiadelphus squarrosus 5 Cladonia spp 2 Bare Ground 1 Rocks 3	Polytrichum ju	ıniperinum	1	
Rhytidiadelphus squarrosus5Cladonia spp2Bare Ground1Rocks3	Rhytidiadelphus loreus		2	
Cladonia spp 2 Bare Ground 1 Rocks 3			5	
Bare Ground 1 Rocks 3				
Bare Ground 1 Rocks 3	Cladonia spp		2	
Rocks 3				
Rocks 3	Bare Ground		1	
			3	
	Tree stumps		3	

Rare	1	26-33%	6
Sparse	2	34-50%	7
Freq <4%	3	51-75%	8
5-10%	4	76-90%	9
11-25%	5	91-100%	10

Date	24/06/2013	Grid Ref	NY12388 13863
Site No	10A	Altitude	113m
Site Name	Ennerdale Water shore cattle	Photo No	84 - 87
Quadrat Size			
-			
Species		Cover	Average Height
Calluna vulgo	ıris	1	
Carex viridulo	a ssp oedocarpa	3	
Drosera rotu	ndifolia	3	
Erica tetralix		2	
Molinia caero	ılea	5	7.5cm (lvs)
Nardus strict	a	5	10cm (lvs)20cm (fls)
Narthecium a	ossifragum	4	4cm (lvs)
Pedicularis sy	lvatica	1	
Pinguicula vu	Igaris	2	
Potentilla ere	ecta	2	
Trichophorum	n cespitosum	1	
Campylopus	atrovirens	4	
Polytrichum d	commune	4	
Sphagnum po	alustre/ papillosum	1	
Marsupella e	marginata	3	
Bare ground	rock	5	
Rare	1		
Sparse	2		
Freq <4%	3		
5-10%	4		
11-25%	5		
26-33%	6		
34-50%	7		
51-75%	8		
76-90%	9		
91-100%	10		

Date	24/06/2013	Grid Ref	NY12436 13870
Site No	10B	Altitude	113m
Site Name	Ennerdale Water shore no cattle	Photo No	88 - 92
Quadrat Size	1m x 1m		
-			
Species		Cover	Average Height
Carex echina	ta	2	
Carex panice	a	3	
Carex viridulo	a ssp oedocarpa	1	
Drosera rotu	ndifolia	3	
Hydrocotyle	vulgaris	1	
Juncus bulbo	sus	2	
Littorela unif	lora	2	
Molinia caer	ulea	4	7cm (lvs)
Nardus strict	a	5	11cm (lvs) 21cm (fls)
Narthecium a	ossifragum	4	2cm (lvs)
Potentilla ere	ecta	1	
Trichophorur	n cespitosum	2	
Campylopus	atrovirens	1	
Polytrichum		1	
Sphagnum sp	р	1	
Marsupella e	marginata	1	
Bare ground,	/rock	4	
Rare	1	•	
Sparse	2		
Freq <4%	3		
5-10%	4		
11-25%	5		
26-33%	6		
34-50%	7		
51-75%	8		
76-90%	9		
91-100%	10		

7. References

Atherton I, Bosanquet S and Lawley M (eds) 2010 Mosses and Liverworts of Britain and Ireland; a field guide. British Bryological Society

Miller K 2006 Establishment of a Vegetation Monitoring Baseline-Ennerdale. Report to Wild Ennerdale project

Paton J A 1999 The Liverwort Flora of the British Isles. Harley Books

Smith A.J.E 2004 The Moss Flora of Britain and Ireland. 2nd Edition. Cambridge University Press: Cambridge

Stace C 1995 New Flora of the British Isles 2nd Edition Cambridge University Press:Cambridge